
# Executive Director's Report



From: Angelique Ashby (via Twitter) notify@twitter.com

- Subject: Angelique Ashby (@AngeliqueAshby) retweeted your Tweet! Date: September 9, 2015 at 6:51 AM
  - To: Natomas Conservancy vhuezo@natomasbasin.org



# Angelique Ashby retweeted your Tweet.



### Natomas Conservancy @Na...

An NBHCP Covered Species, White-faced ibis at work, helping farmers reduce insect loads.



#### Settings | Help | Opt-out | Download app

Twitter Inc. 1255 Market Street Suite DOD San Erancisco. CA 04102

#### The Natomas Basin Conservancy Sacramento Area Flood Control Agency

#### September 9, 2015

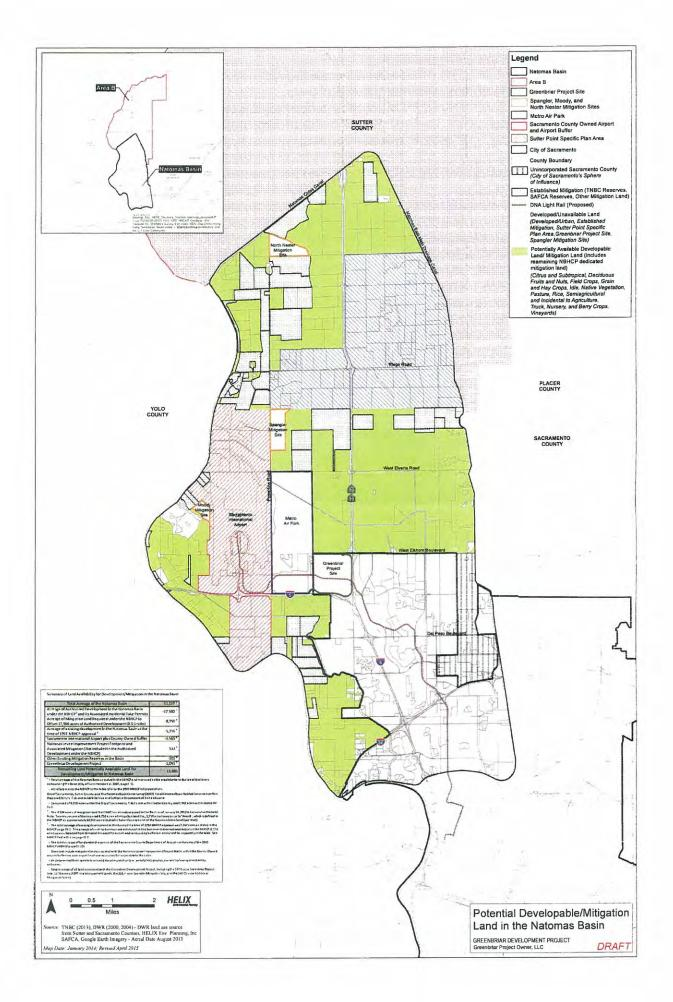
- I. Master Agreement
  - a. Signed March 4, 2009; Amendment 1 March 12, 2012
  - b. Annual Estimate Procedure
    - estimated/actual TNBC labor
    - managed acreage percentage of overhead
  - e. 2014 Summary of Expenses
  - .d. 2015 Anticipated Expenses
  - e. EPS Update on SAFCA HCF Cost Model
    - fixed asset inventory and replacement costs
  - f. CVRWQCB Irrigated Lands Regulatory Program (PNSSNS Subwatershed Group)
  - g. Natomas Farms East Outlet Reconfiguration Project reseeding
  - K. Irrigation Well Testing
  - i. Marsh Monitoring by ICF
- 2. Implementation Agreement 1 Brookfield
  - a. Signed June 3, 2009; Amend 1 September 16, 2010; Amend 2 May 19, 2011; Amend 3 - March 15, 2012; Amend 4 - March 6, 2013; Amend 5 - August 21, 2014
  - b. Historic Income and Expense Summary
  - d. 2014 Summary of Expenses
  - e. 2015 Anticipated Expenses
  - f. Tenant Lease
- 3. Implementation Agreement 2 Novak
  - a. Signed April 3, 2013
  - b. 2014 Summary of Expenses
  - d. 2015 Anticipated Expenses
  - e. Conservation Easement
  - f. Water Service
  - g. SSIP/SSMP
- Implementation Agreement 3 Pappa-Rosa
  - a. Signed April 3, 2013; Amend 1 ??, 2015
  - b. 2014 Summary of Expenses
  - d. 2015 Anticipated Expenses
  - e. Conservation Easement
  - f. SSIP/SSMP
  - g. Sale of Area X to RD 1000
- 5. Implementation Agreement 4 Sharma & AKT Agricultural Fields
  - a. Signed November 1, 2013
  - b. 2014 Summary of Expenses
  - c. 2015 Anticipated Expenses
  - d. Conservation Easement
  - e. SSIP/SSMP
  - f. Tenant Lease

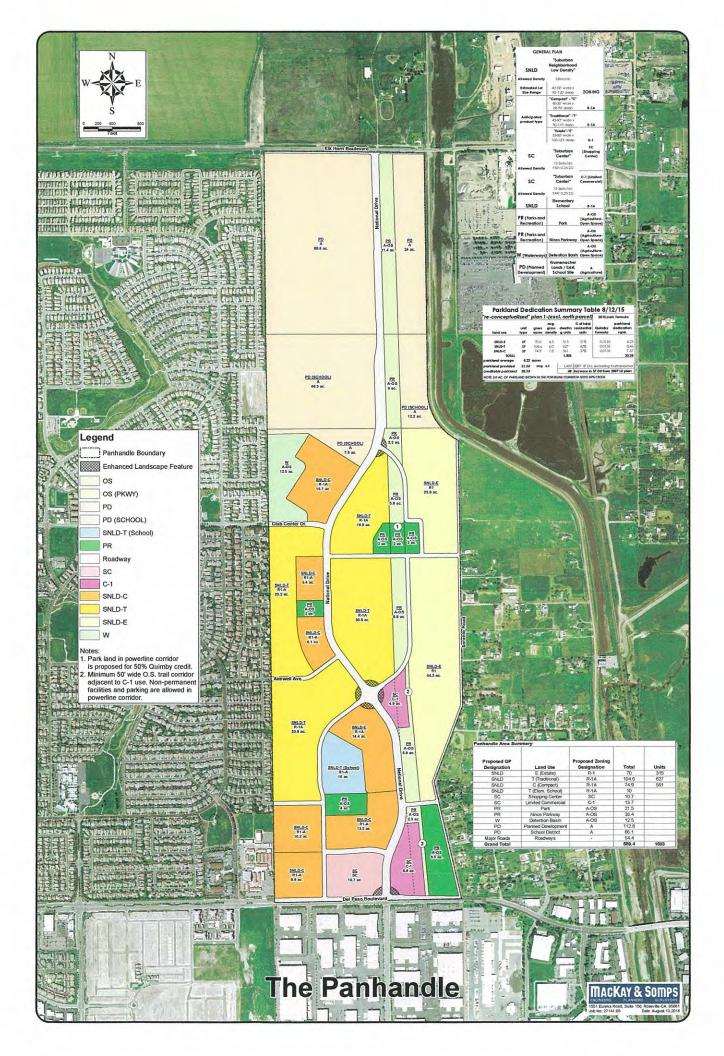
- 6. Implementation Agreement 5 South Sutter
  - a. Signed September 22, 2014
  - b. 2014 Summary of Expenses
  - c. 2015 Anticipated Expenses
  - d. Conservation Easement
  - e. SSIP/SSMP
  - f. Slope Repairs
- 7. Implementation Agreement 6 Willey
  - a. Signed August 21, 2014
  - b. Interim until USACE constructs West Drain realignment
  - c. 2014 Summary of Expenses
  - d. 2015 Anticipated Expenses
- 8. Implementation Agreement 7 Hewitt
  - a. Signed November 10, 2014
  - b. Interim until transfer to Sacramento County Airports
  - c. Water Source (none)
- Implementation Agreement 8 Sharma, AKT & Natomas Farms West Marshes

   a. Not anticipated until September 2016
  - b.
  - c.
- 10. Implementation Agreement 9 Lower GGS Canal Monitoring
  - a. Not anticipated until October 2016
  - b.
- Implementation Agreement A0 Woodlands

   a. Not anticipated before 2019
   b.
- 12. TNBC-SAFCA Agreements Flow Chart
- Natomas Farms West

   Fence Agreement
- 14. TNBC Cummings Tracta. Fish Well 2 Joint Use and Easement Agreement
- 15. TNBC Huffman West Tracta. Lauppe TNBC Joint Use and Easement Agreement
- 16. Miscellaneousa. Piezometers
  - b. pipe to nowhere
  - c. water control structures (define who owns), etc.





Department of Community Development Lori A. Moss, Director



#### Divisions

Administrative Services Building Permits & Inspection Code Enforcement County Engineering Economic Development & Marketing Planning & Environmental Review

August 14, 2015

RECEIVED

Dear Natomas Area Land Owner:

A group of Natomas area land owners (Applicants) have been working diligently over the past several years to evaluate the complex issues related to future development of portions of the Natomas area in Sacramento County. This effort involves regular meetings with the County of Sacramento Department of Community Development, and includes coordination on planning, engineering, environmental, and airport issues. The Applicants applied to the County Board of Supervisors who initiated the "Northwest Master Plan" (known as the Natomas Vision Plan) in February 2012. This process has resulted in a land use entitlement proposal from the Applicants submitted September 2014 including changes to the County's Urban Services Boundary (USB) for the Natomas area, and more detailed land use entitlements for the area north of Elkhorn Boulevard and east of Highway 99 (North Precinct).

The County is inviting land owners whose property is outside the proposed future urbanization areas (e.g. outside the proposed USB of the Sacramento County General Plan) as part of that Natomas Vision Plan to an informational meeting. The purpose of this meeting is to provide you with information relevant for properties outside future urbanization areas, including discussion on overall approach to the application process including the expansion of the USB and the Habitat Conservation Plan.

The meeting will be held on **September 1, 2015 at 3:00 p.m.** at AECOM, 2020 L Street, in the Coastal Conference Room on the 4<sup>th</sup> floor.

Application materials for the Natomas Vision Plan, Control Nos. 20030171 and PLNP2014-00172 are available online at: http://www.planningdocuments.saccounty.net/

If you have any questions, please contact either Sheryl Lenzie at <u>lenzies@saccounty.net</u> or (916) 874-7722, or Surinder Singh at <u>singhsu@saccounty.net</u> or (916) 874-5462.

Sincerely,

eigham Moffitt

Leighann Moffitt Planning Director



SEP 2 \* 2015

COUNTY OF SUTTER...established 1850

Donna M. Johnston

County Clerk-Recorder – Registrar of Voters – Clerk of the Board of Supervisors RECEIVED

### NOTICE OF PUBLIC HEARING

Notice is given that at 6:00 p.m. on Tuesday, September 29, 2015, in the Sutter County Supervisors Chambers, Hall of Records Building, 466 Second Street, Yuba City, CA, the Sutter County Board of Supervisors will hold a public hearing on the following:

## Authorization to establish reduced Williamson Act contract terms of nine (9) years including a related reduction of property tax benefits, to be effective beginning calendar year 2016.

If you require special accommodations to participate in the public hearing, please contact the Clerk of the Board at (530) 822-7106.

Copies of the staff report and supporting documents will be available for public review or purchase at the Clerk of the Board, 1160 Civic Center Blvd., Yuba City, CA, beginning at 12:00 noon on the Friday before the meeting. All interested parties are invited to attend and express their opinions or provide written comments before the hearing. If you challenge the proposed Project in court, you may be limited to raising only those issues you or someone else raised at the public hearing described in this notice, or in written correspondence delivered to the Clerk of the Board of Supervisors at, or prior to, the public hearing.

DONNA M. JOHNSTON, CLERK-RECORDER by: Alicia Draves, Deputy

Clerk-Recorder 433 Second Street Yuba City, CA 95991 Tel: (530) 822-7134 Fax: (530) 822-7214 Clerk of the Board of Supervisors 1160 Civic Center Blvd. Suite A Yuba City, CA 95993 Tel: (530) 822-7106 Fax: (530) 822-7103

Visit us online at www.co.sutter.ca.us

Registrar of Voters 1435 Veteran Memorial Circle Yuba City, CA 95993 Tel: (530) 822-7122 Fax: (530) 822-7587



Sacramento Groundwater Authority Managing Groundwater Resources in Northern Sacramento County 5620 Birdcage Street, Suite 180 Citrus Heights, CA 95610

Tel: (916) 967-7692 Fax: (916) 967-7322 www.sgah2o.org



California American Water

Carmichael Water District

Citrus Heights Water District

City of Folsom

City of Sacramento

County of Sacramento

Del Paso Manor Water District

Fair Oaks Water District

Golden State Water Company

Natomas Central Mutual Water Company

Orange Vale Water Company

Rio Linda / Elverta Community Water District

Sacramento Suburban Water District

San Juan Water District

Agricultural and Self-Supplied Representative John Roberts, Executive Director Natomas Basin Conservancy 2150 River Plaza Dr., Suite 460 Sacramento, CA 95833

Dear Mr. Roberts,

September 23, 2015

I am writing to provide information related to the groundwater basin underlying northern Sacramento County, which may be of interest to you as an entity reliant on groundwater as a supply within your area of responsibility. Since 1998, the Sacramento Groundwater Authority (SGA) has served as the primary groundwater management agency responsible for ensuring a sustainable groundwater supply underlying our region. SGA was formed to implement the groundwater management element of a long-term water resources plan known as the Sacramento Water Forum Agreement. The Agreement is based on the coequal objectives of providing reliable water supplies for our region's economy and protecting and enhancing the environment of the lower American River.

SGA covers the portion of Sacramento County north of the American River, and was created as a joint powers agency by the County of Sacramento and the cities of Sacramento, Folsom, and Citrus Heights. Those jurisdictions appoint members to the SGA board from 14 water supply agencies, as well as a representative of self-supplied agriculture and self-supplied industry. SGA's activities include:

- Monitoring water levels and water quality within the groundwater basin,
- Providing a framework to account for groundwater use by water supply agencies to ensure long term sustainability,
- Tracking and responding to regional-scale groundwater contamination,
- Taking all necessary actions to comply with state law regarding groundwater management.

SGA Letter September 23, 2015 Page two of two

More detail on SGA's management activities can be found at our website <u>www.sgah2o.org</u>. As a result of SGA oversight, and actions by local water suppliers, the groundwater basin underlying northern Sacramento County is relatively healthy. Groundwater levels, which declined in some parts of the basin over several decades prior to the late 1990s, are now stabilizing and recovering. The groundwater basin has served an important role in being able to supply water during the current drought. This is in contrast to much of the San Joaquin Valley, which has recently been in the news for overdraft, subsidence and water quality problems.

In 2014, the Sustainable Groundwater Management Act (SGMA) was passed by the legislature and signed by Governor Brown. The Act requires creation of a Groundwater Sustainability Agency (GSA) for groundwater basins in the state by June 30, 2017, followed by development of a Groundwater Sustainability Plan by 2022. The Act provides for state intervention if local management requirements are not met. SGA is well situated to continue its management actions under the new state law. In order to continue to comply with state law, the SGA Board of Directors will consider becoming the Groundwater Sustainability Agency (GSA) for its jurisdictional area.

Among other conditions, SGMA requires a GSA to consider the interests of all users of groundwater and to establish a list of persons interested in the management of the groundwater basin. If you wish to be added to the list, or otherwise want to discuss groundwater in the region, please contact Rob Swartz at (916) 967-7692 or <u>rswartz@rwah2o.org</u>.

Sincerely,

John Woodling Executive Director

